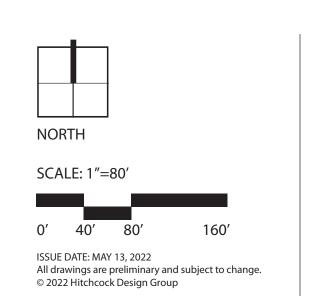


Legend

- Gravel Parking Lot
- Sledding Hill
- © Community Garden
- Picnic Shelter
- Outdoor Grills
- Trailhead Signage
- **©** Limestone Pathway
- Grassed Pathway
- Stepped Pathway
- Split Log Pathway
- Native Area Management
- Slope Stabilization
- Stone Stepper Creek Crossing
- Limestone Outcropping / Water Access
- Overlook with Stone Seatwalls
- Council Ring / Gathering Area
- Boardwalk
- **®** Boardwalk Observation Point
- Oredging Haul Road
- Buried Dredging Pipe





PREPARED FOR:

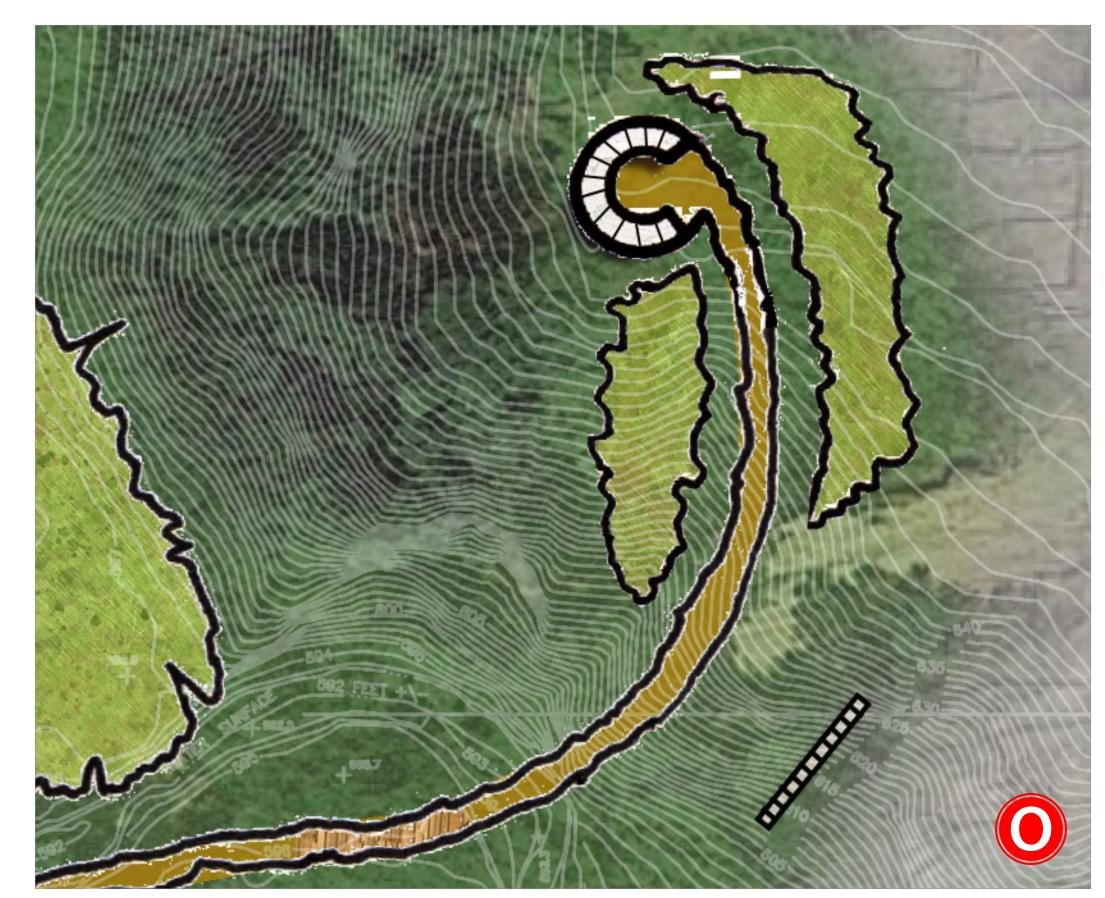
Lake Wildwood HOA



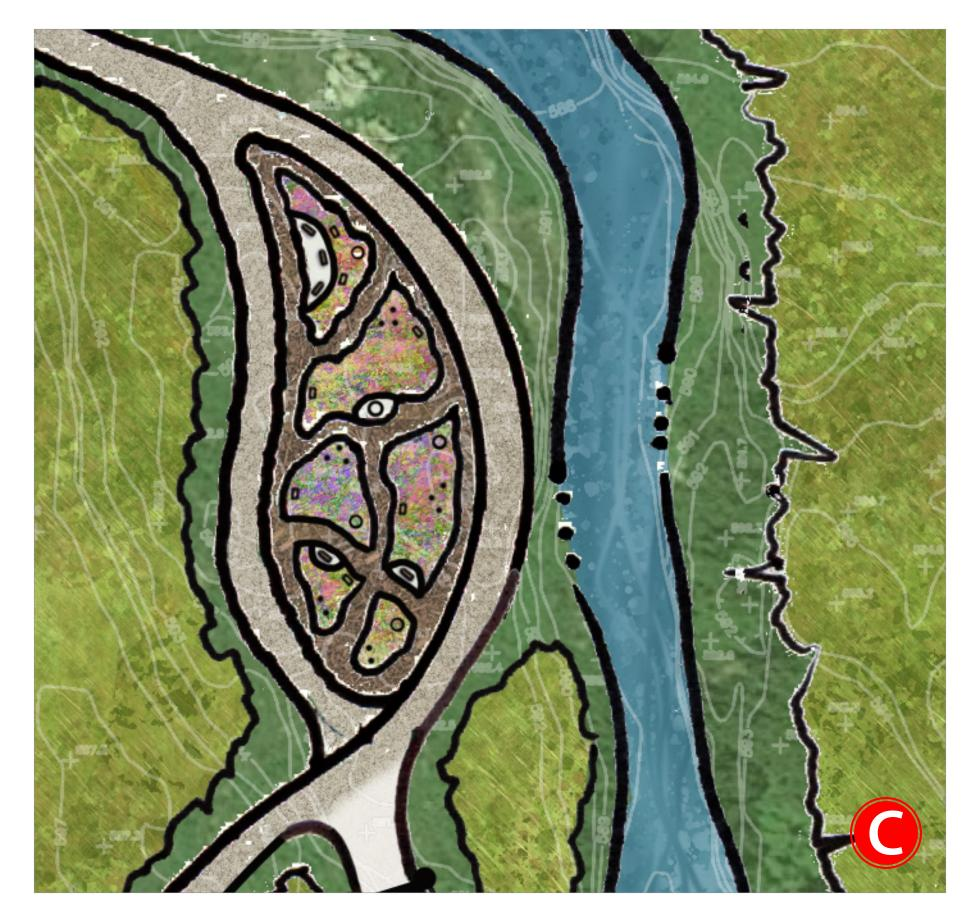




Picnic Shelter / Gathering Space



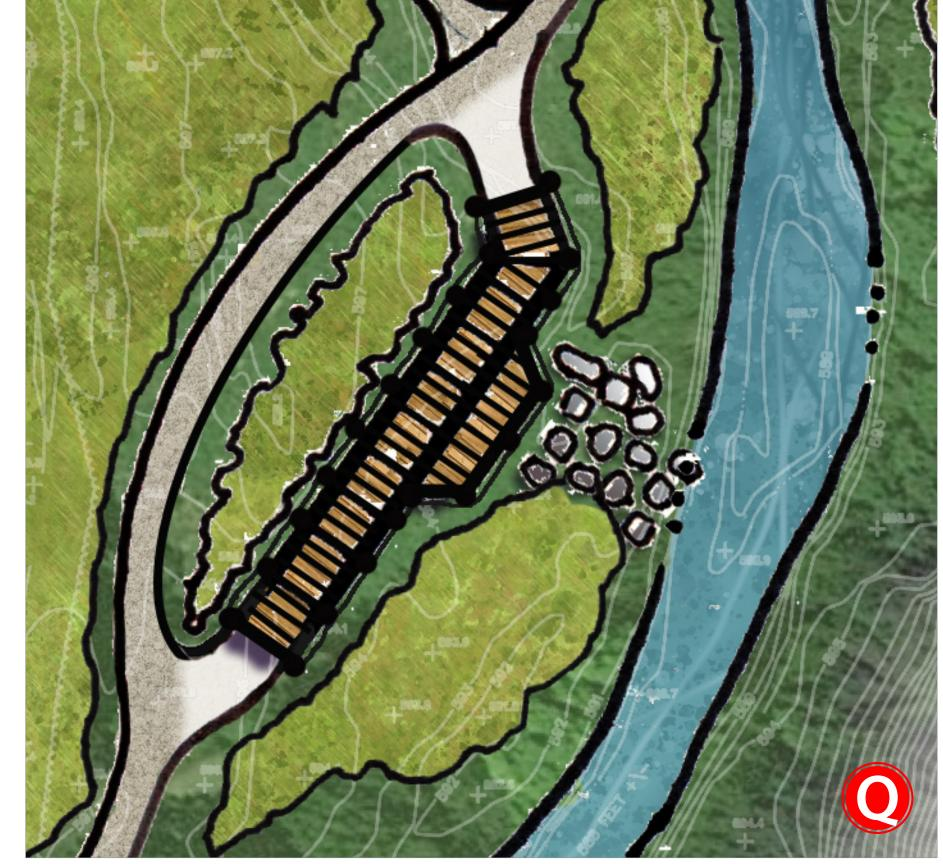
Overlook with Stone Seatwall



Community Garden



Council Ring / Gathering Space



Boardwalk with Observation Platform




Concept Plan Lake Wildwood HOA Varna, Illinois

Lake Wildwood HOA

ISSUE DATE: MAY 13, 2022 All drawings are preliminary and subject to change. © 2022 Hitchcock Design Group




Gravel Parking Lot



Sledding Hill



Comp Images Lake Wildwood HOA Varna, Illinois



Community Garden



Shade Sail



Bird Houses / Bee Houses



Plant Identification Markers

Lake Wildwood HOA



Metal Prefabricated Picnic Shelter



Trail Markers






Wooden Custom Picnic Shelter



Outdoor Grills



Trailhead Signage



Comp Images Lake Wildwood HOA Varna, Illinois

Lake Wildwood HOA



Limestone Pathways



Stepped Pathway



Native Area Management



Grassed Pathways





Split Log Pathway



Slope Stabilization

PREPARED FOR: Lake Wildwood HOA



Stone Stepper Creek Crossing



Limestone Outcropping / Water Access



Comp Images Lake Wildwood HOA Varna, Illinois



Overlook with Stone Seatwall



Council Ring / Gathering Space



Boardwalk



Boardwalk Observation Platform

PREPARED FOR:

Lake Wildwood HOA